

**Cork City Development Plan** 2015 - 2021









# Table of Contents

High quality versions of all the maps below are also available on our website: www.corkcitydevelopmentplan.ie

### **Zoning and Development Plan Objectives**

- Map Key
- Map 1 City Centre and Docklands Zoning Objectives
- Map 2 City Centre Development Objectives
- Map 3 Central Suburbs Objectives
- Map 4 North Central Suburbs Objectives
- Map 5 North Eastern Suburbs Objectives
- Map 6 South Eastern Suburbs Objectives
- Map 7 South Central Suburbs Objectives
- Map 8 South Western Suburbs Objectives
- Map 9 North Western Suburbs Objectives

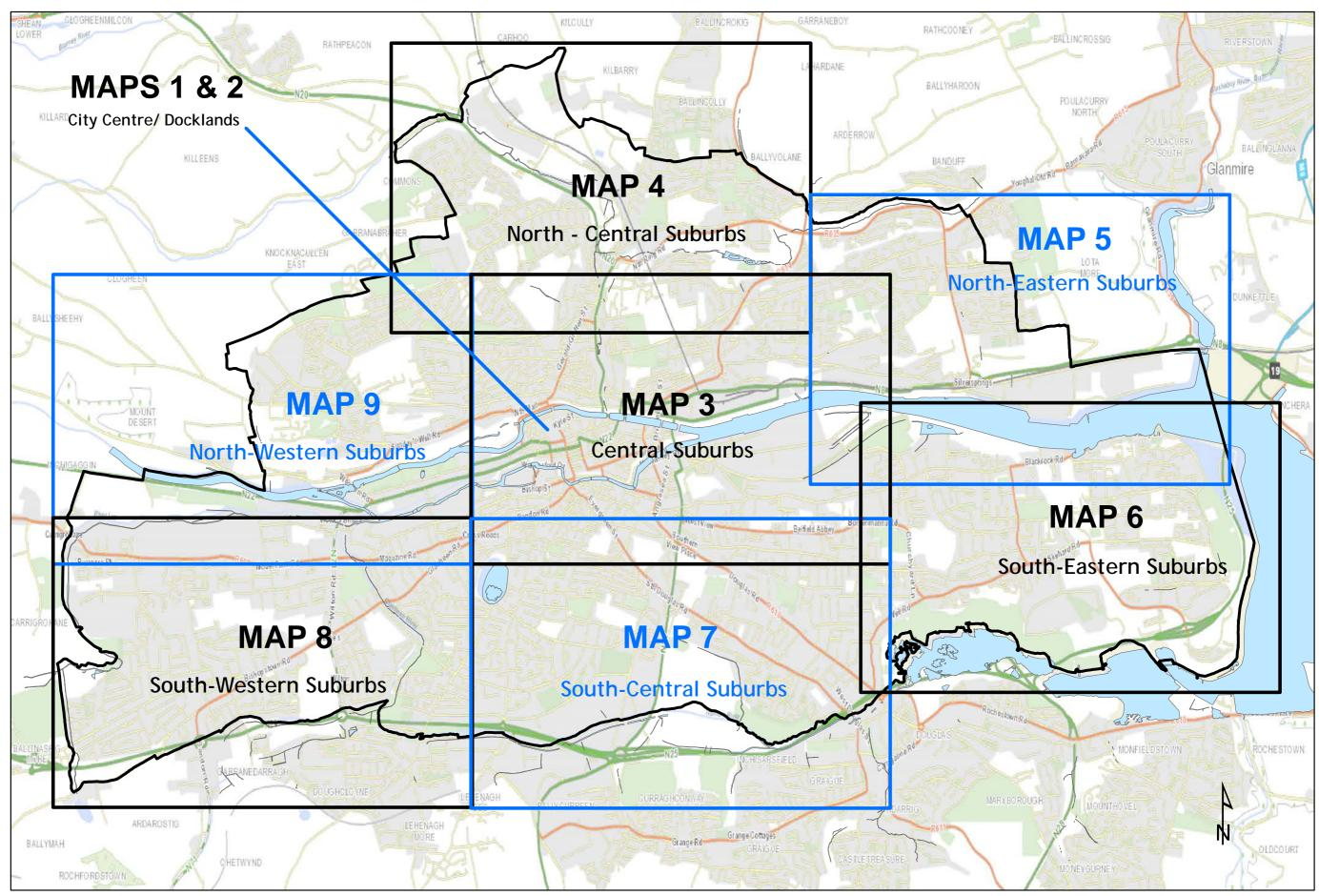
### **Other Mapped Development Objectives**

- Map 10 Existing Local Area Plans
- Map 11 Car Parking Zones
- Map 12 Views and Prospects City Centre and Docklands (1)
- Map 13 Views and Prospects City Centre and Docklands (2)
- Map 14 Views and Prospects: North-West
- Map 15 Views and Prospects: North-East
- Map 16 Views and Prospects: South-East
- Map 17 Views and Prospects: South-Centre
- Map 18 Views and Prospects: South-West
- Map 19 Cork Public Safety Zone (Outer)

Copyright Cork City Council 2015 – all rights reserved. Includes Ordnance Survey Ireland data reproduced under OSi. Licence number 2015/05/CCMA/CorkCityCouncil © Ordnance Survey Ireland. All rights reserved.



### Map Key - Zoning & Development Plan Objectives

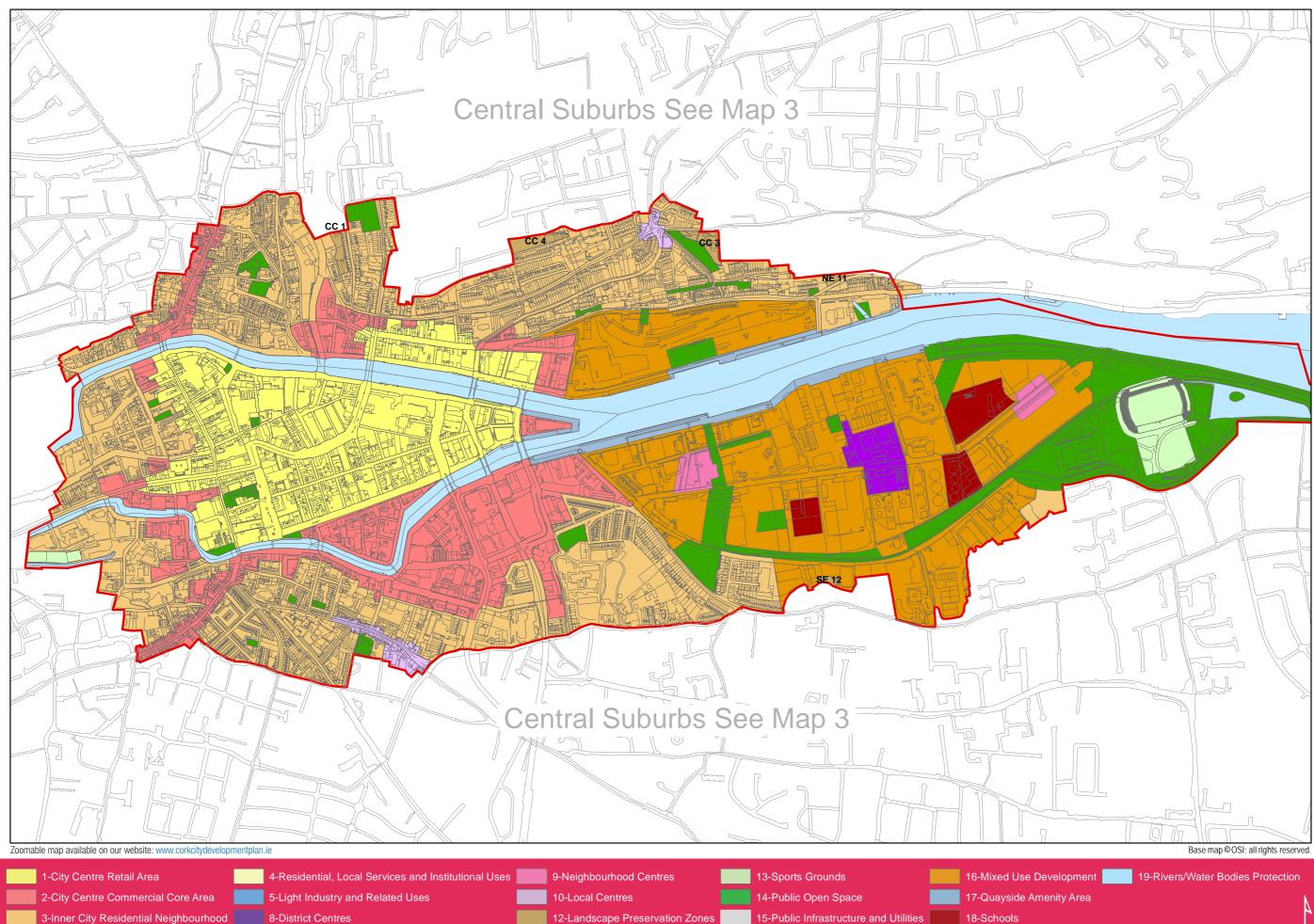


### **Volume Two: Mapped Objectives**

Base map © OSI; all rights reserved.

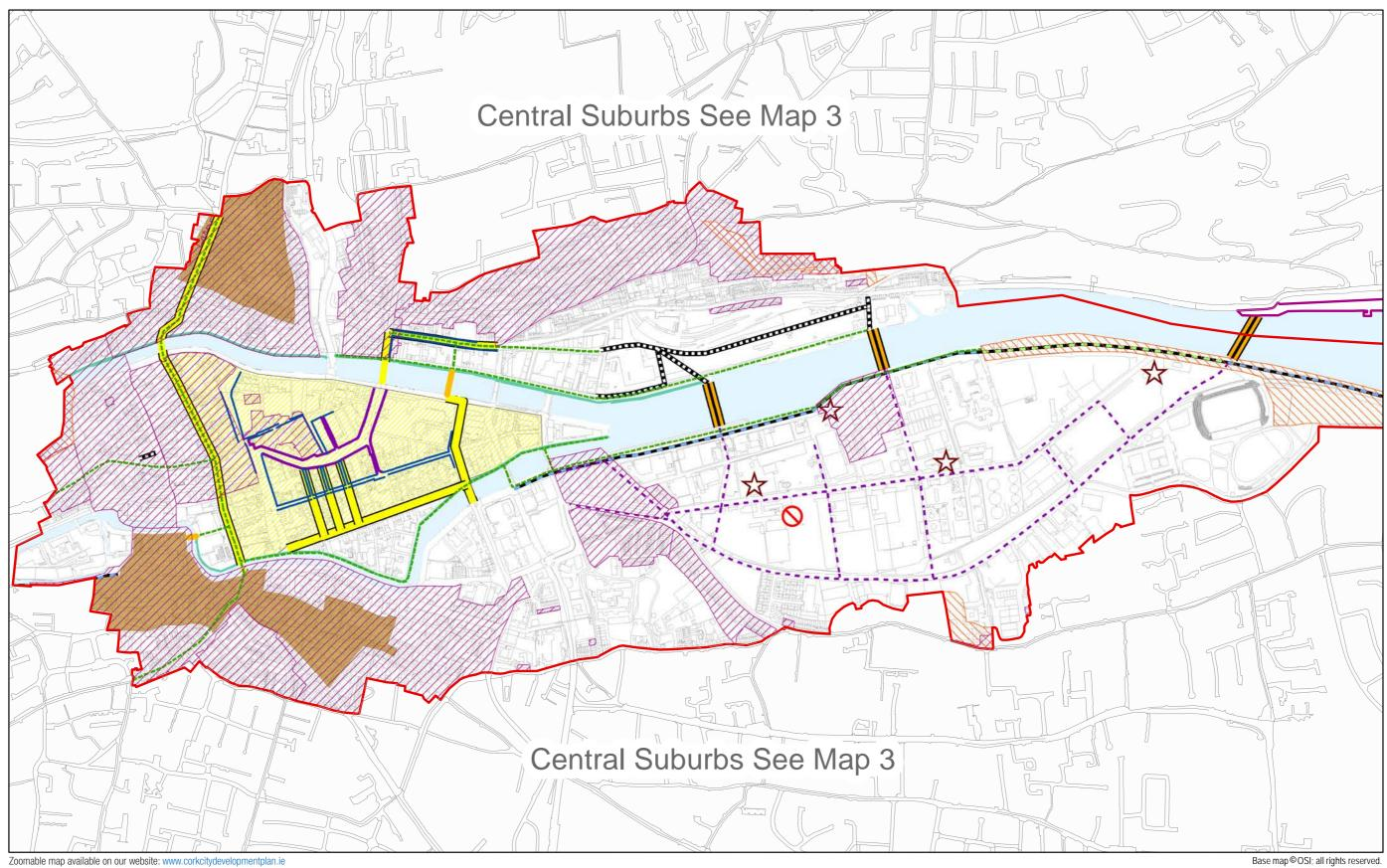
### MAP 1 - City Centre and Docklands Zoning Objectives

3-Inner City Residential Neighbourhood 8-District Centres



Cork City Development Plan 2015-2021

# MAP 2 - City Centre and Docklands Objectives





LAP to be prepared Areas of High Landscape Value Architectural Conservation Areas Historic Street Character Areas **Cultural Precinct** 

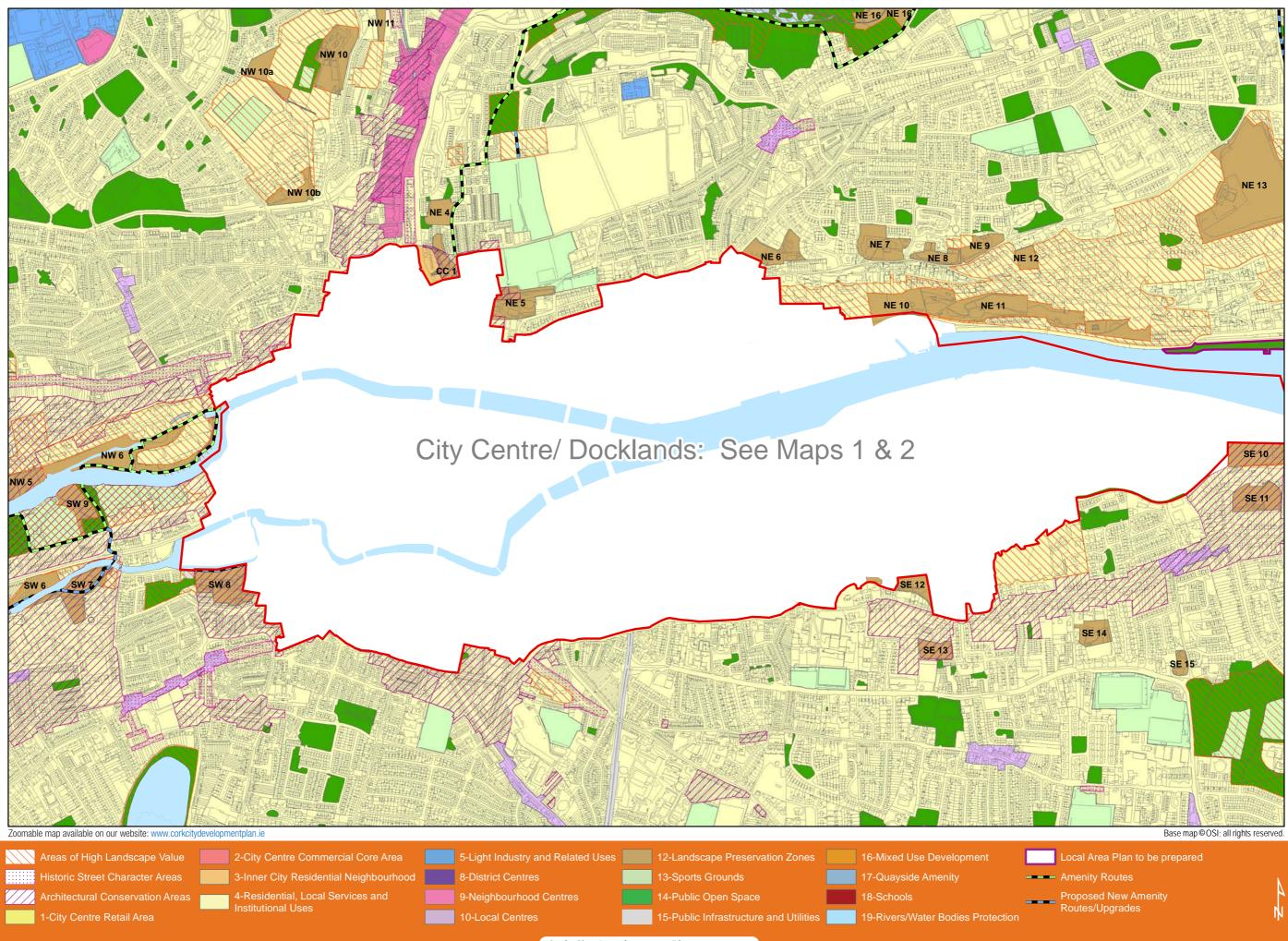
- $\widehat{\mathbf{a}}$ Proposed Tall Buildings Location
  - Primary Retail Frontages
  - Key Secondary Retail Frontages
- Public Realm Improvements
- Waterfront Amenity Area

- Strategic Pedestrian Links
- Pedestrian Priority Area
- Pedestrian Bridges
- Amenity Routes
- Proposed New Amenity Routes/Upgrades

Cork City Development Plan 2015-2021

- •••••• New or Realigned Streets
  - Indicative New Streets
  - Bridge Infrastructrue
  - SEVESO Site  $\bigcirc$

# MAP 3 - Central Suburbs Objectives

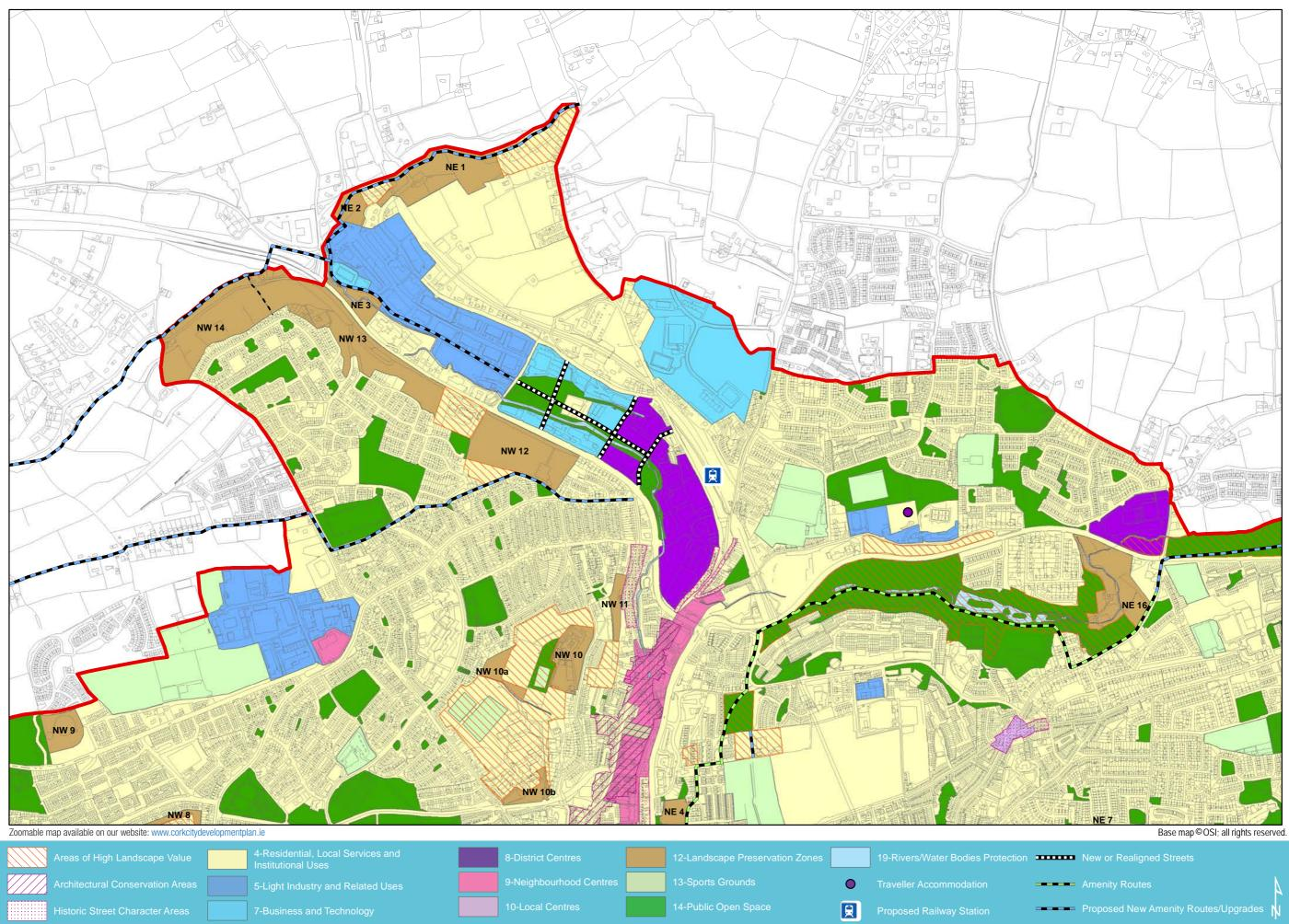


Cork City Development Plan 2015-2021

#### **Volume Two: Mapped Objectives**

04

# MAP 4 - North Central Suburbs Objectives

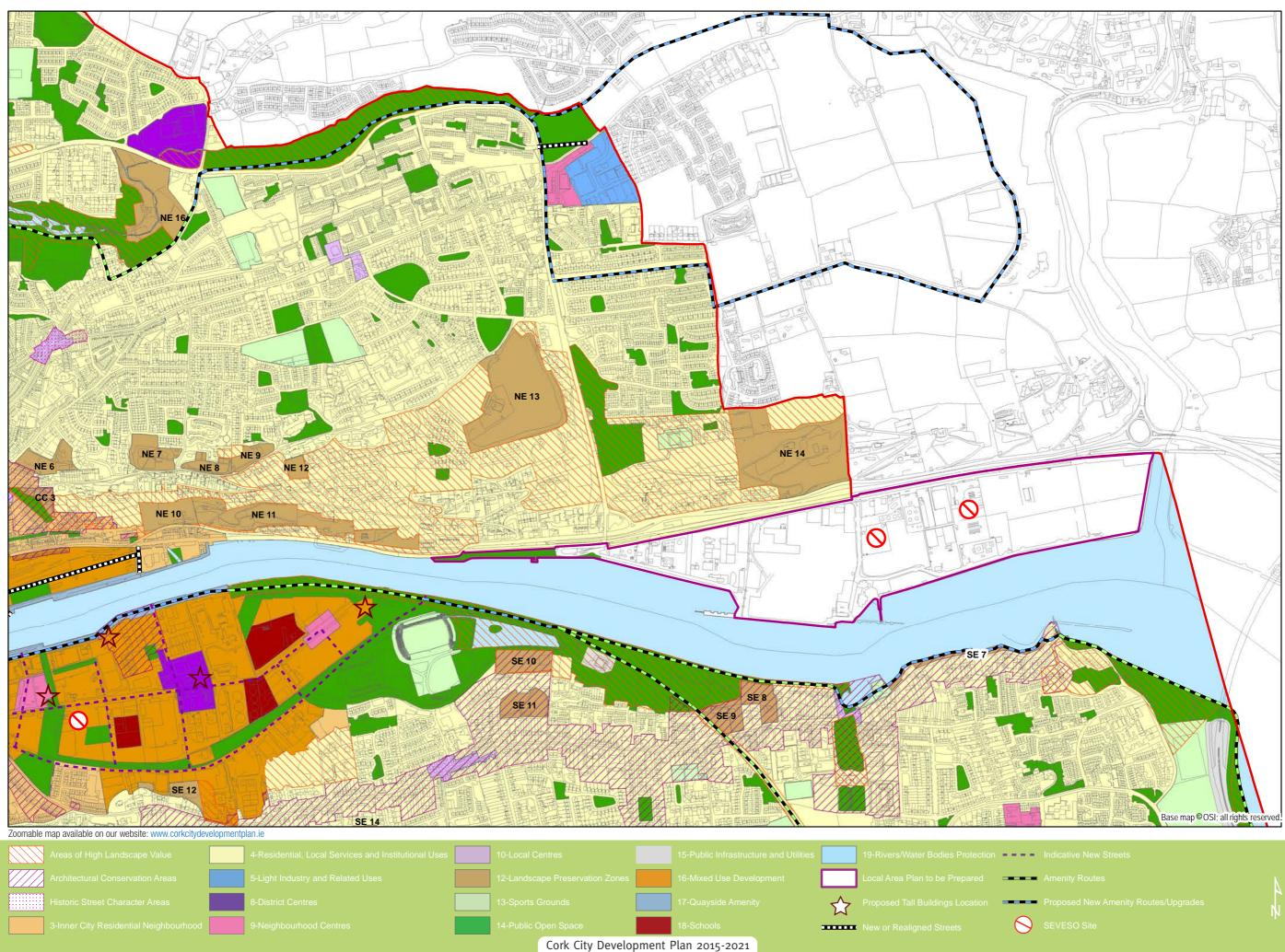


Cork City Development Plan 2015-2021

### **Volume Two: Mapped Objectives**

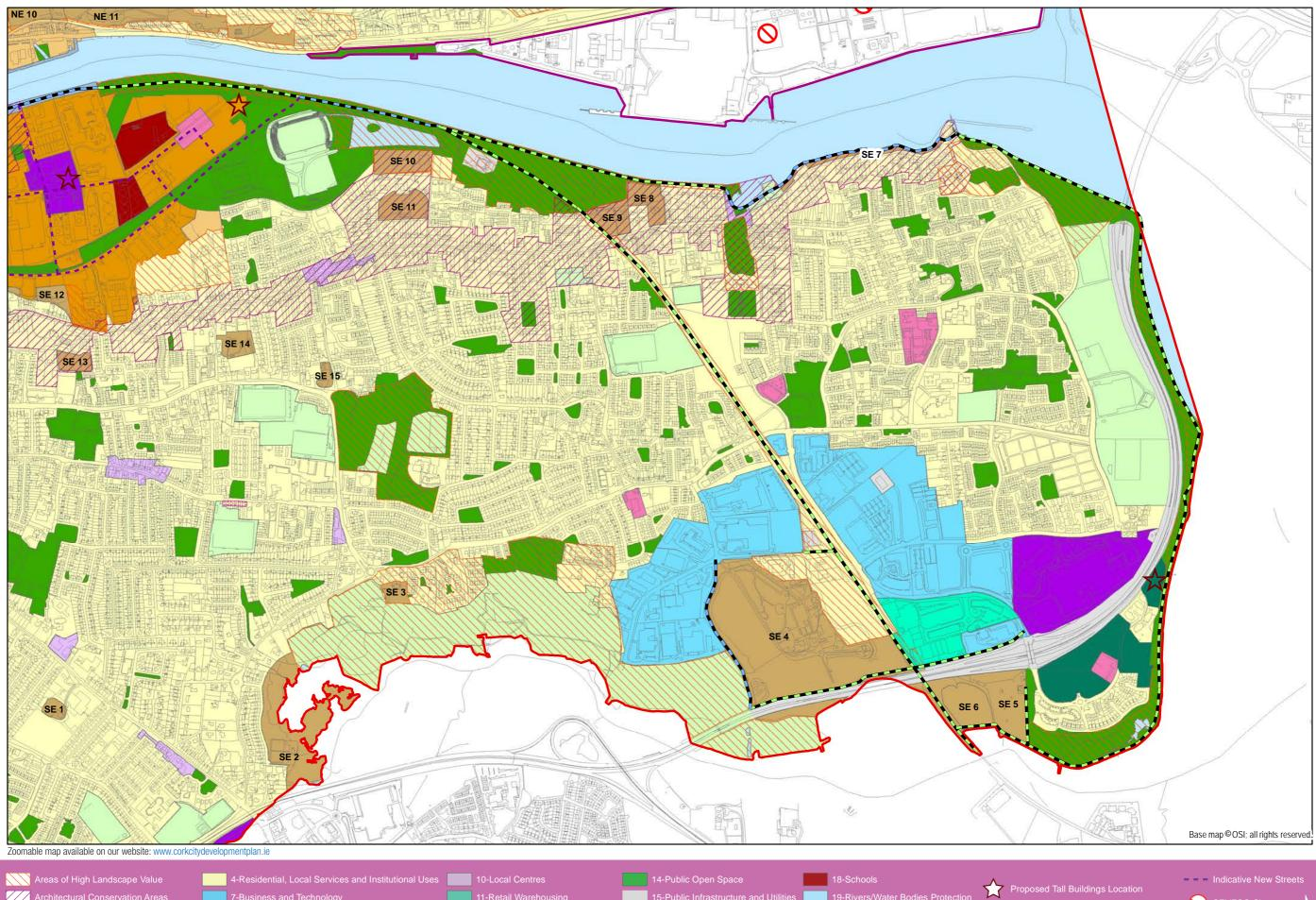
05

# MAP 5 - North Eastern Suburbs Objectives





# MAP 6 - South Eastern Suburbs Objectives



- Architectural Conservation Areas
- 7-Business and Technology
- 8-District Centres
- 3-Inner City Residential Neighbourhood 9-Neighbourhood Centres

- 13-Sports Grounds
- 15-Public Infrastructure and Utilities 19-Rivers/Water Bodies Protection
  - 20-Mixed Used Jacob's Island
- Amenity Routes

Cork City Development Plan 2015-2021

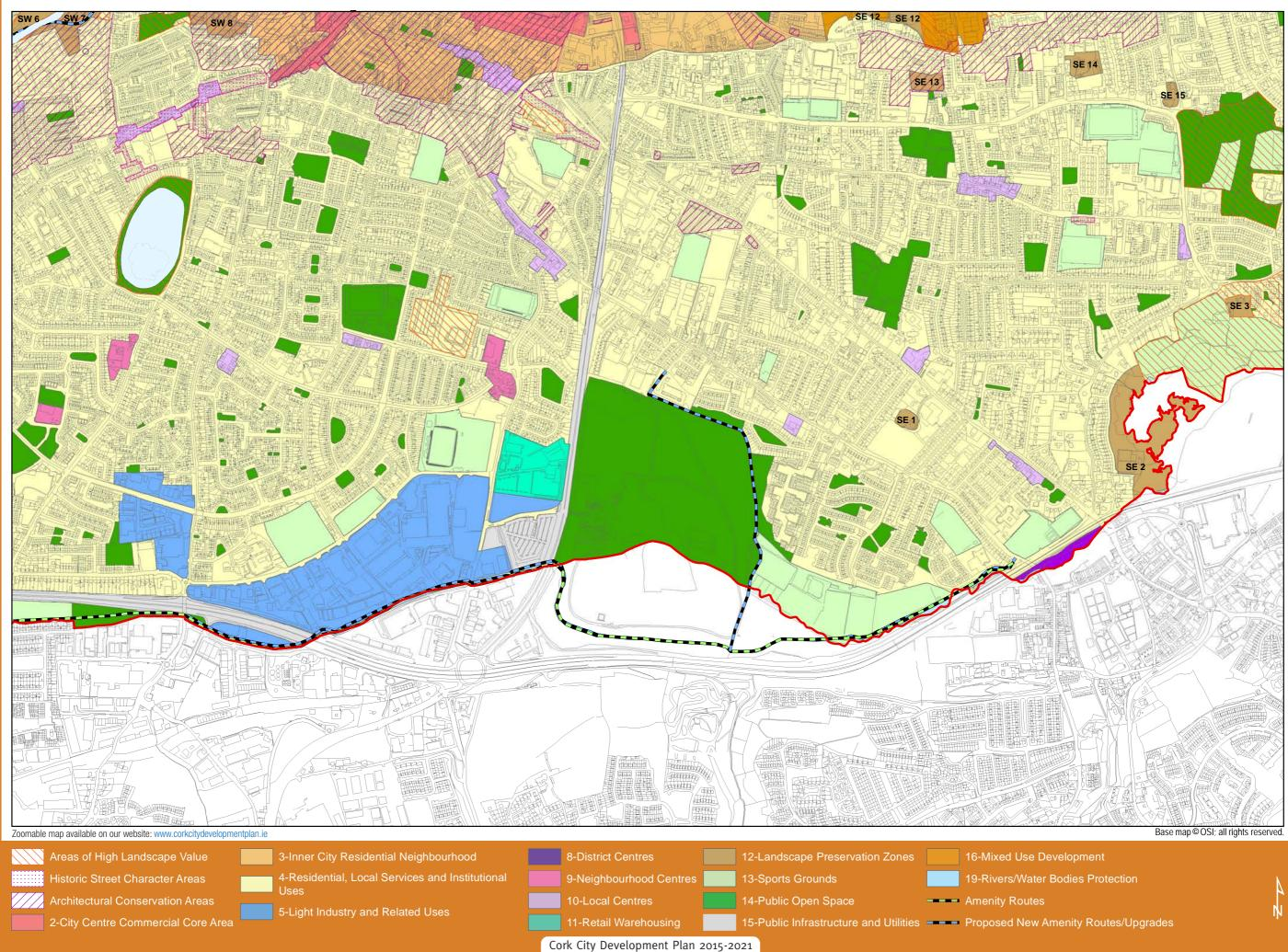
### **Volume Two: Mapped Objectives**

Local Area Plan to be Prepared Proposed New Amenity Routes/Upgrades

SEVESO Site

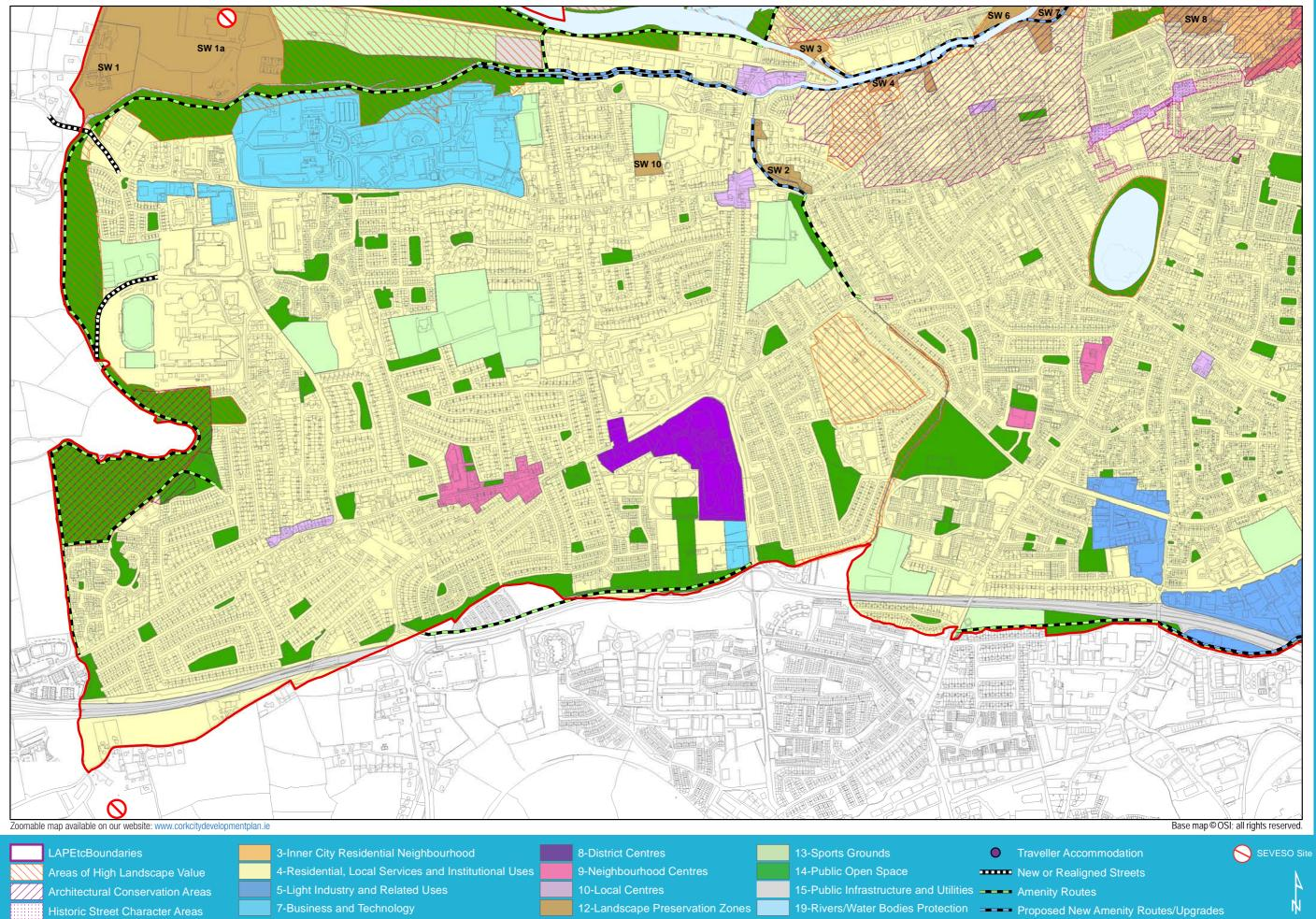


# MAP 7 - South Central Suburbs Objectives



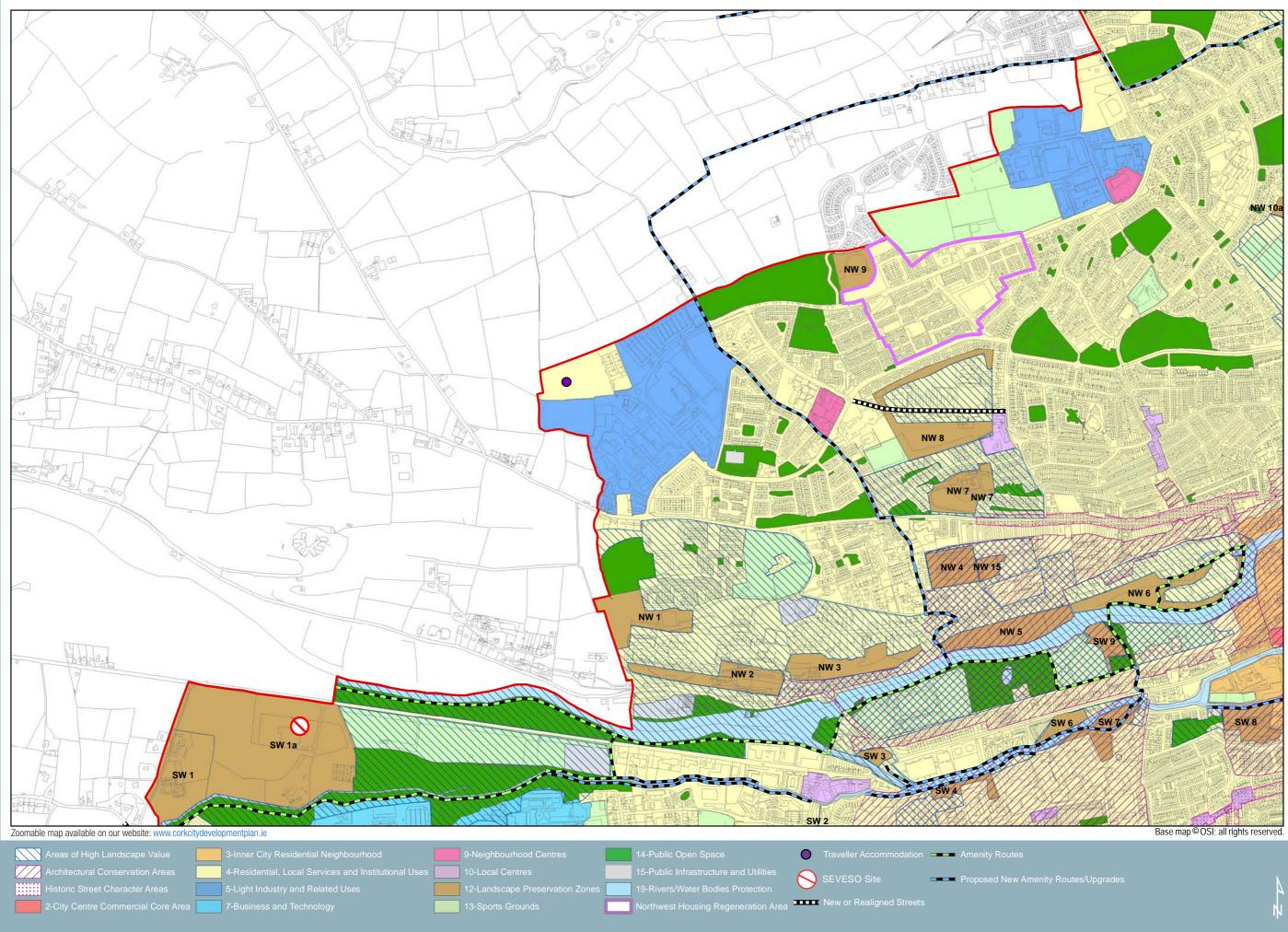
# MAP 8 - South Western Suburbs Objectives

2-City Centre Commercial Core Area



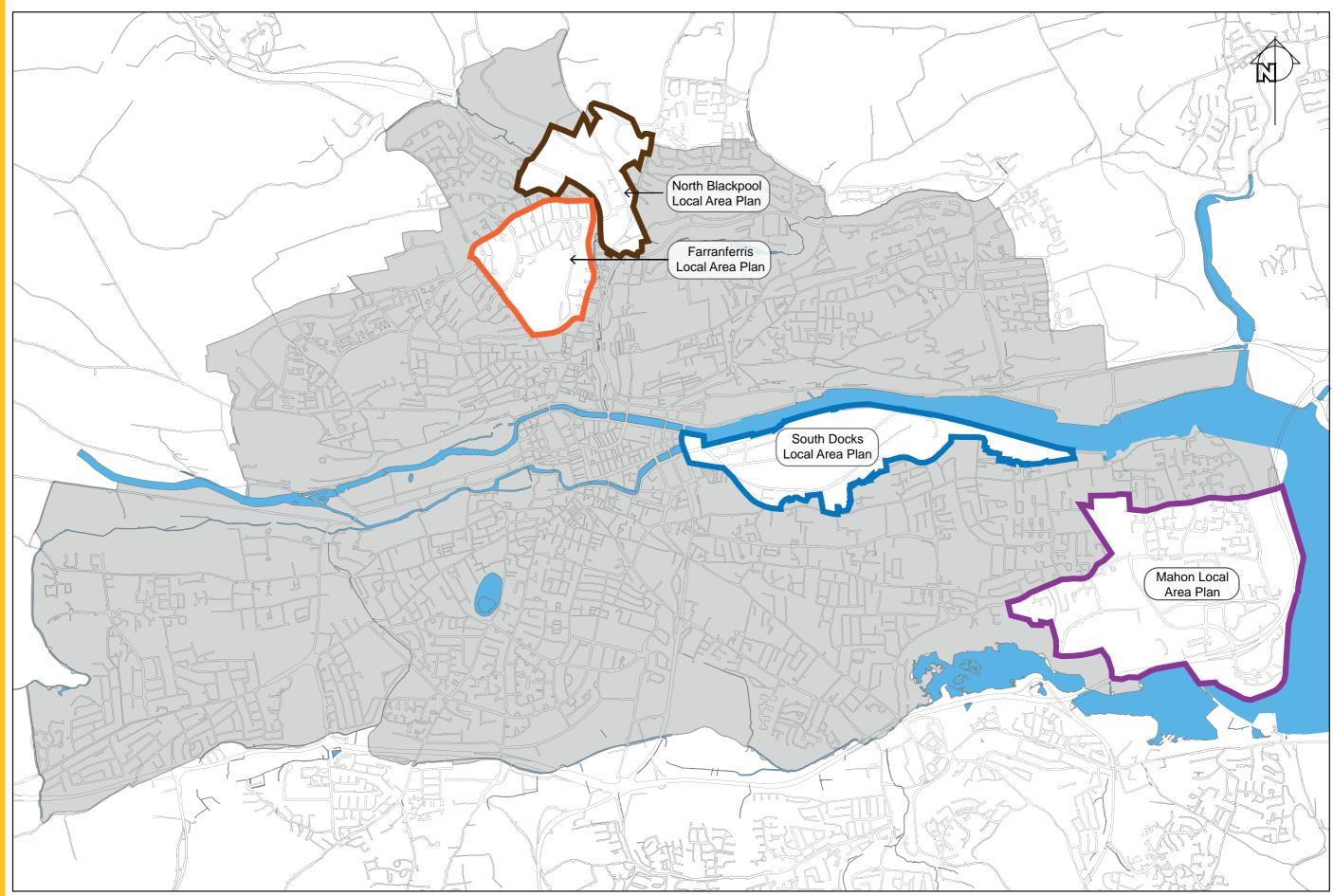
Cork City Development Plan 2015-2021

# MAP 9 - North Western Suburbs Objectives



Cork City Development Plan 2015-2021

# MAP 10 - Existing Local Area Plans

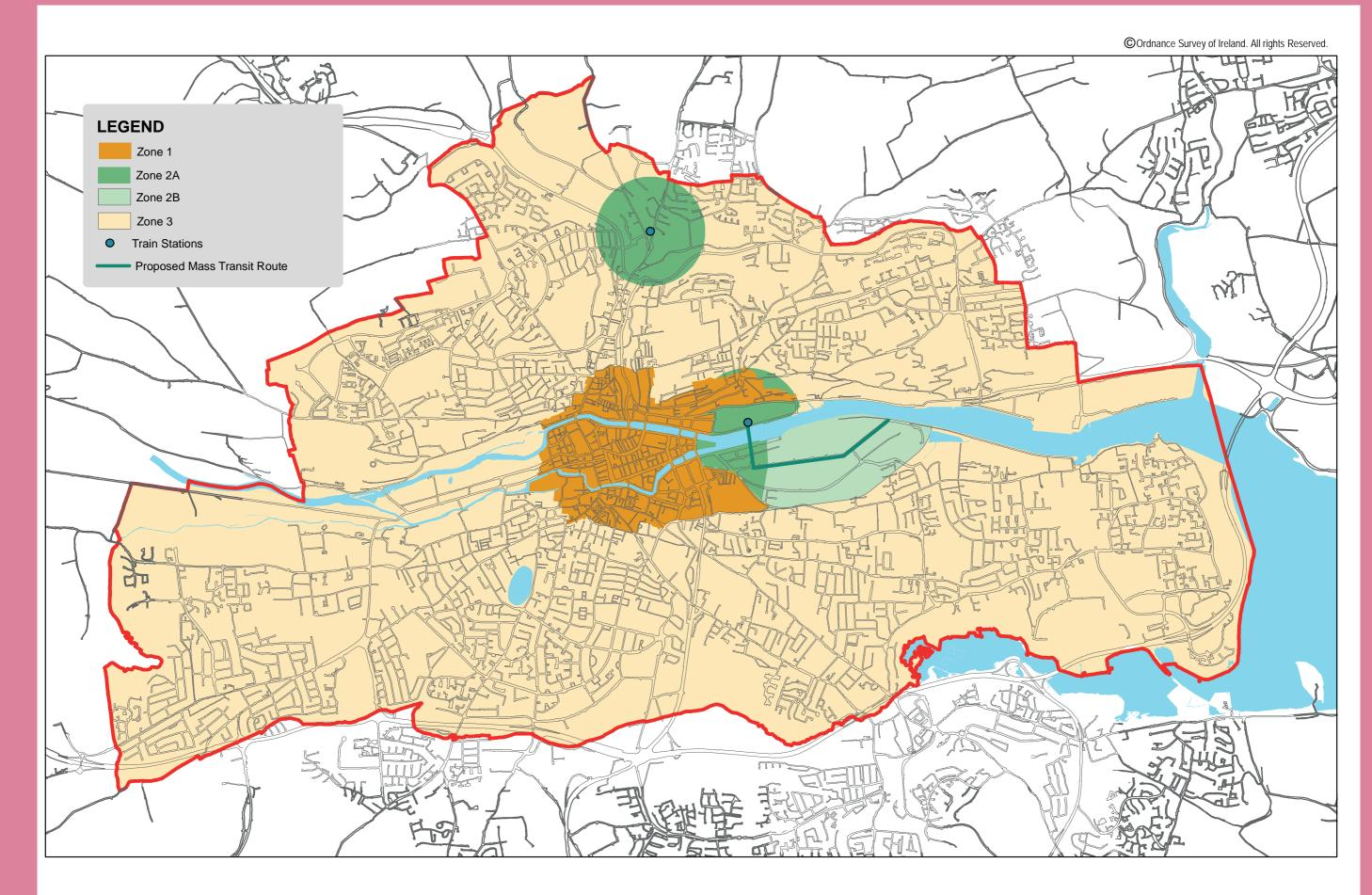


Zoomable map available on our website: www.corkcitydevelopmentplan.ie

#### **Volume Two: Mapped Objectives**

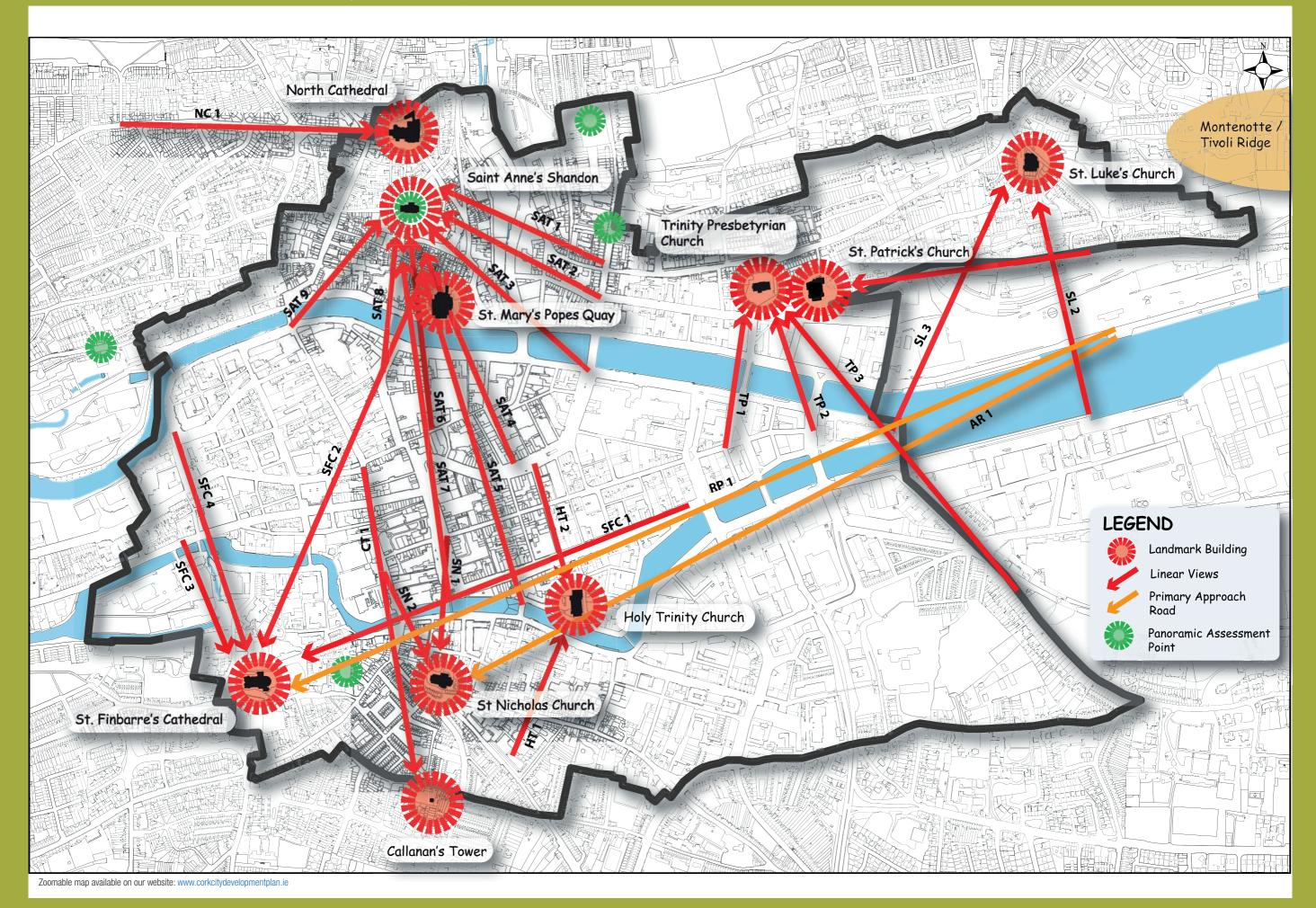
11

# MAP 11 - Car Parking Zones

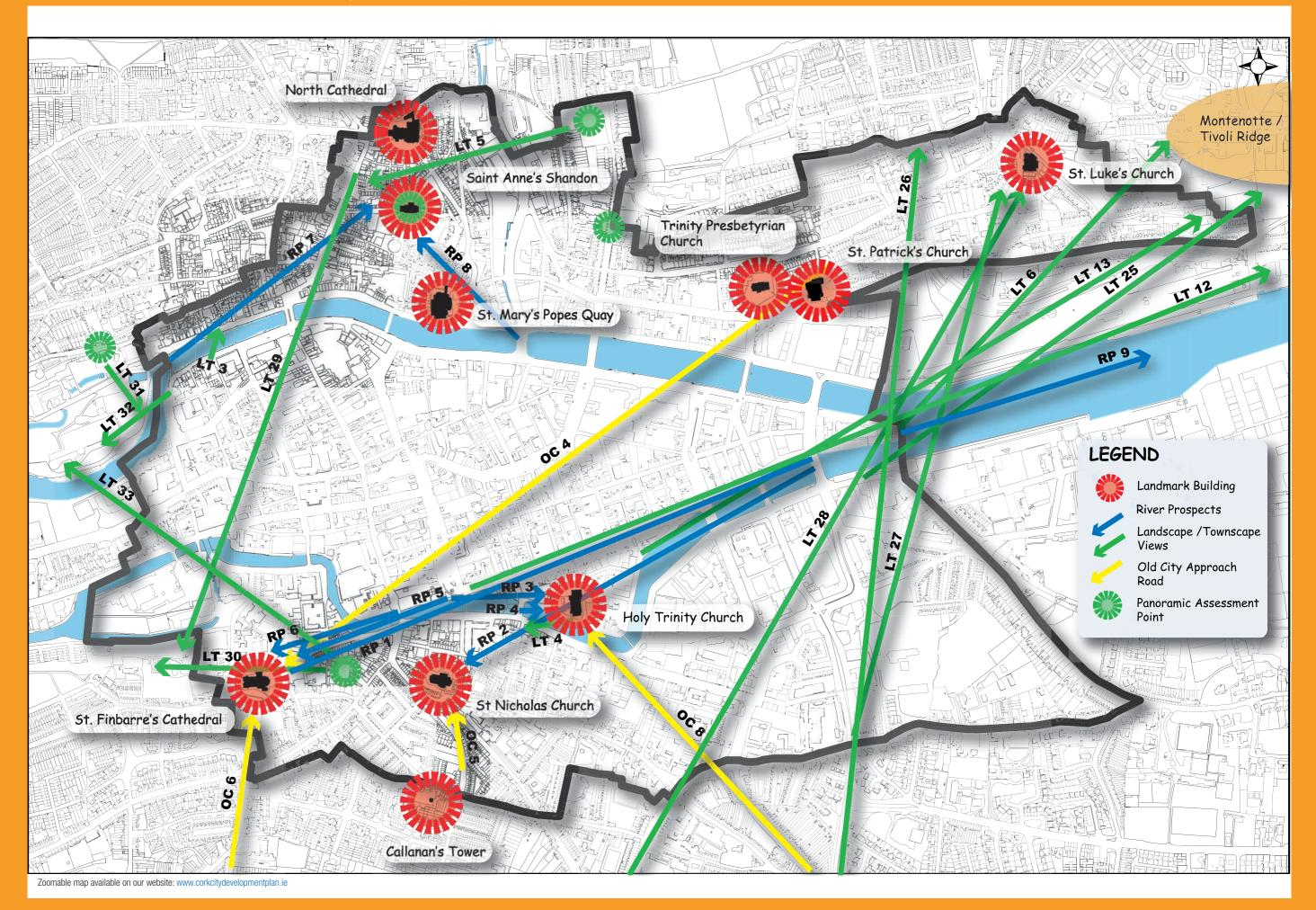




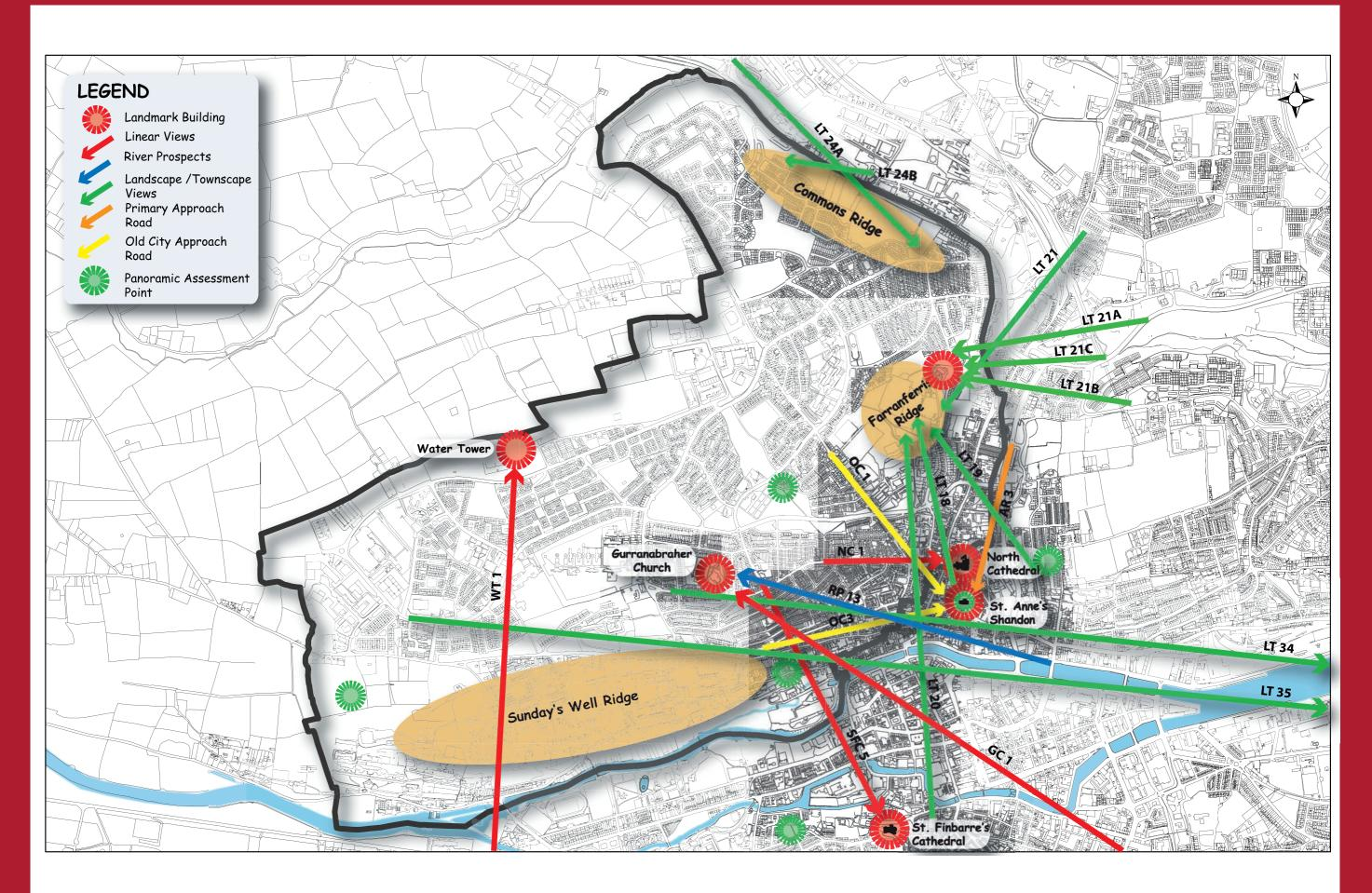
### MAP 12 - Views and Prospects City Centre and Docklands (1)



### MAP 13 - Views and Prospects City Centre and Docklands (2)

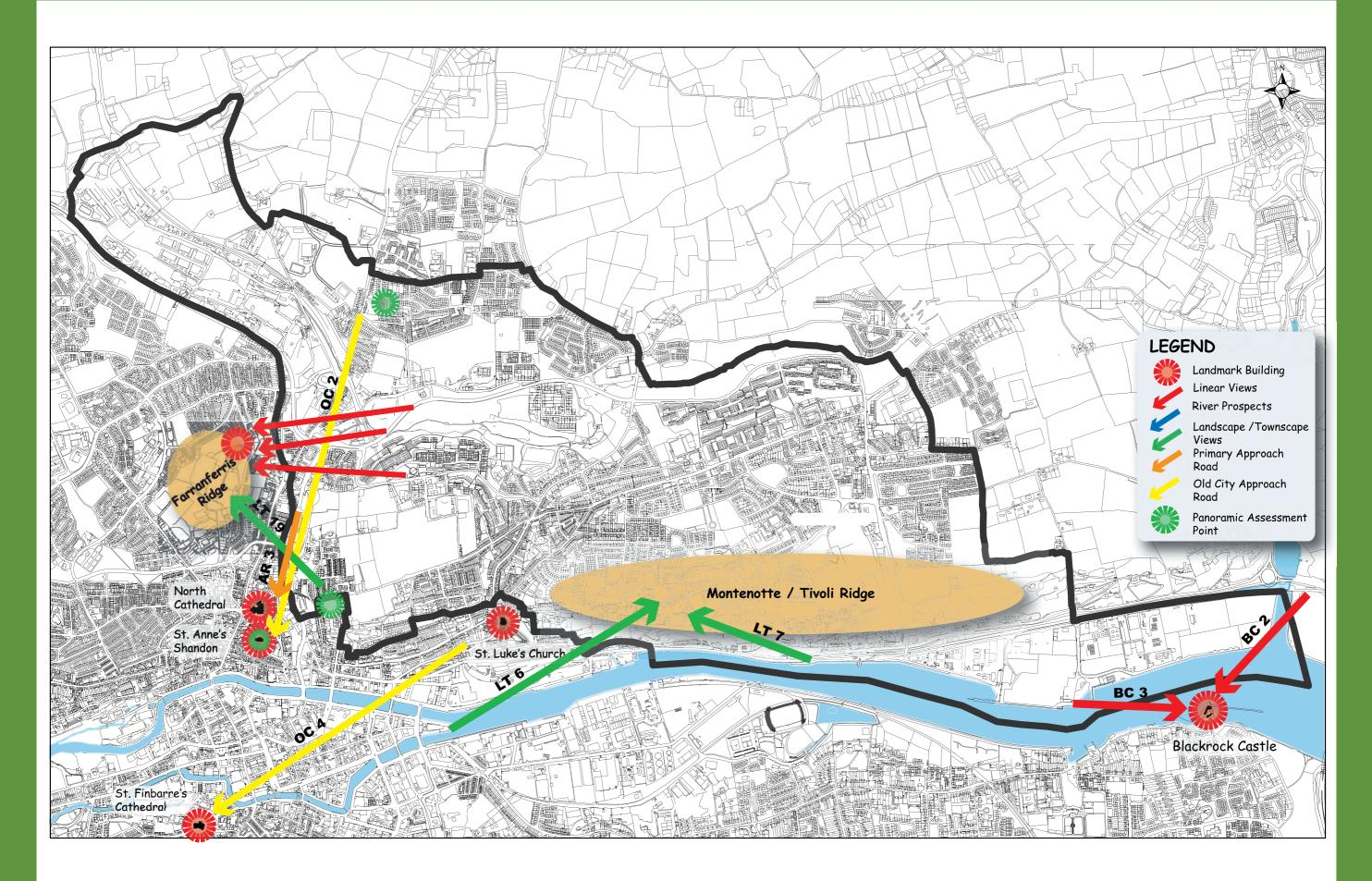


# MAP 14 - Views and Prospects: North-West



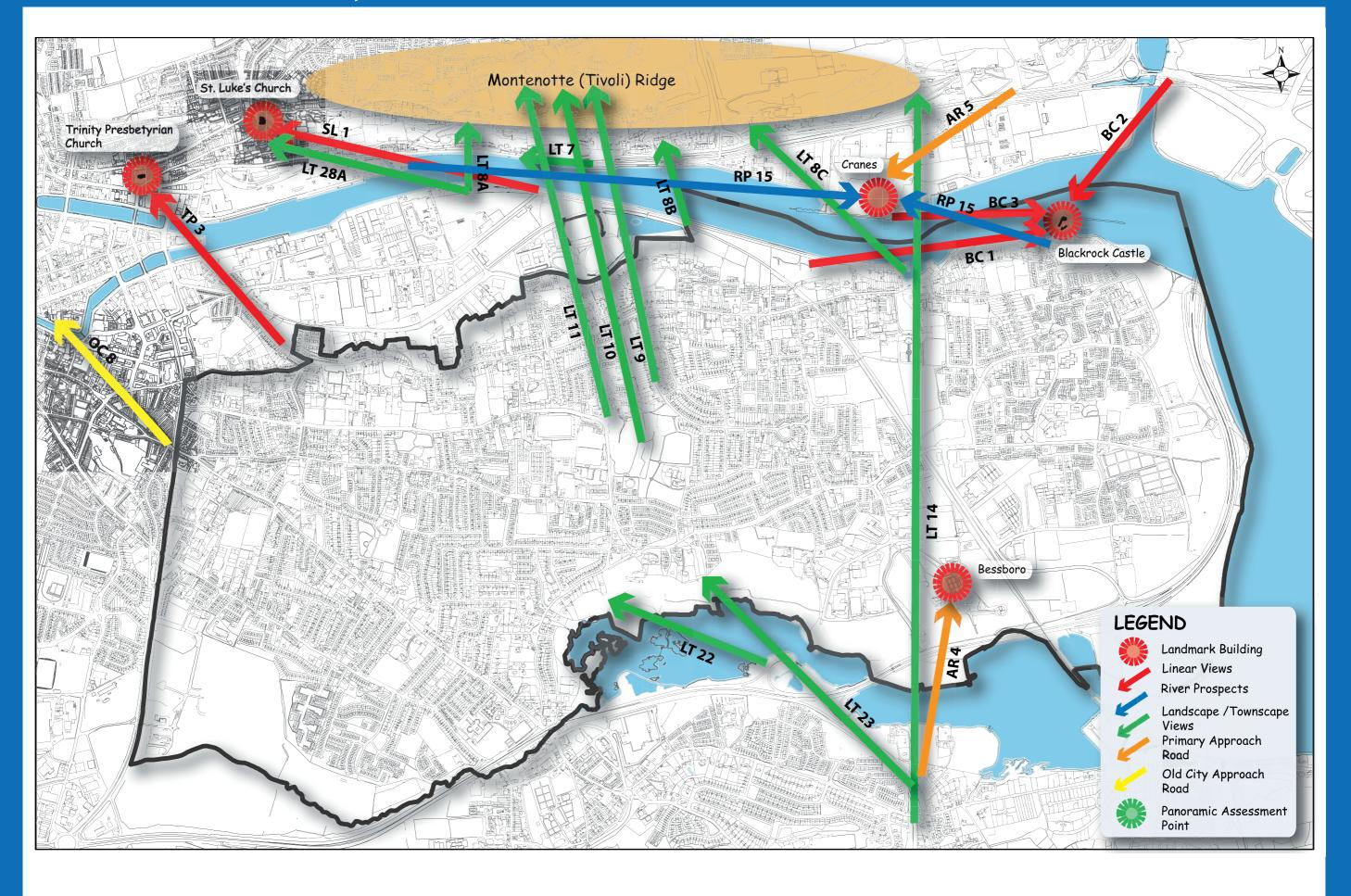


# MAP 15 - Views and Prospects: North-East

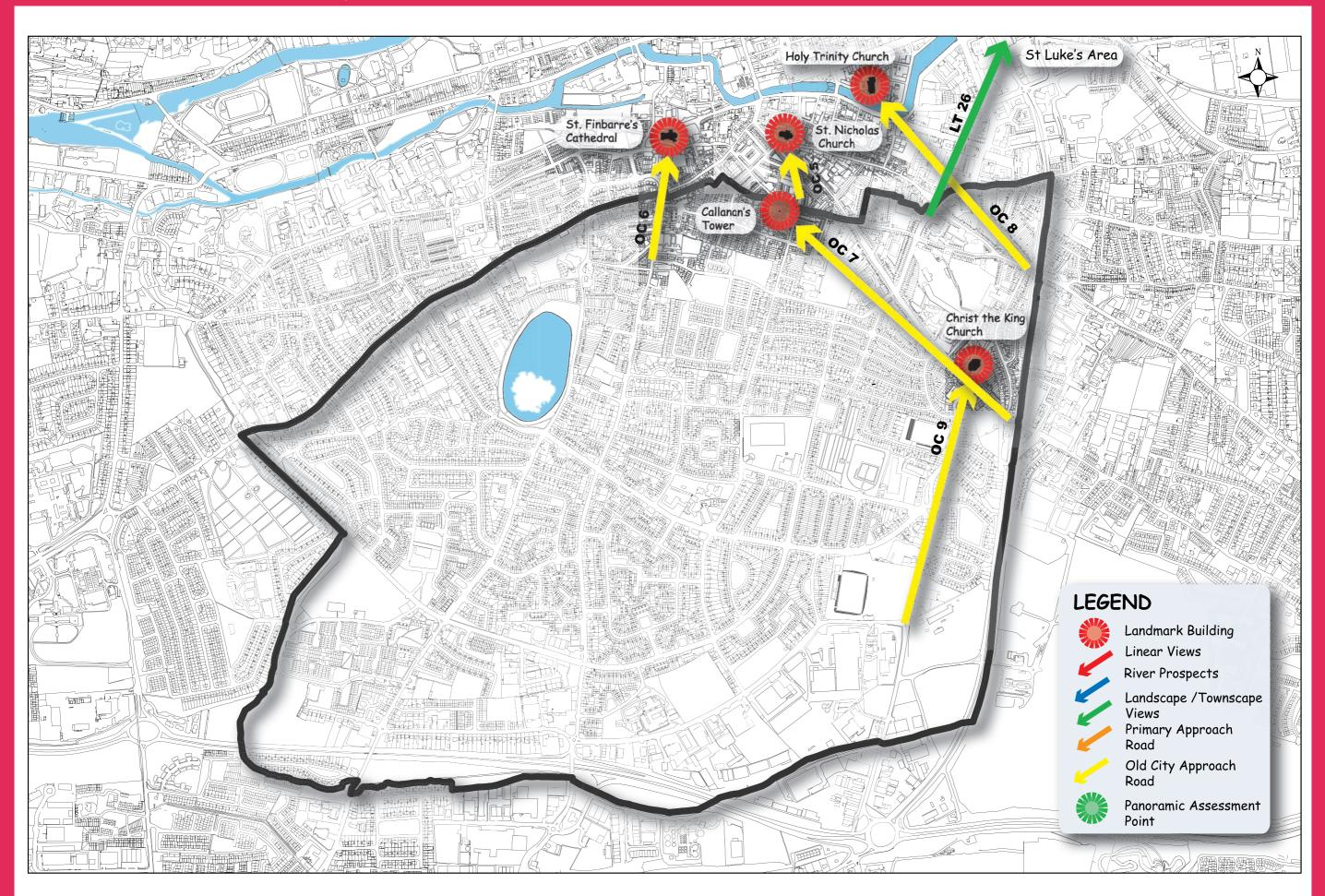




# MAP 16 - Views and Prospects: South-East

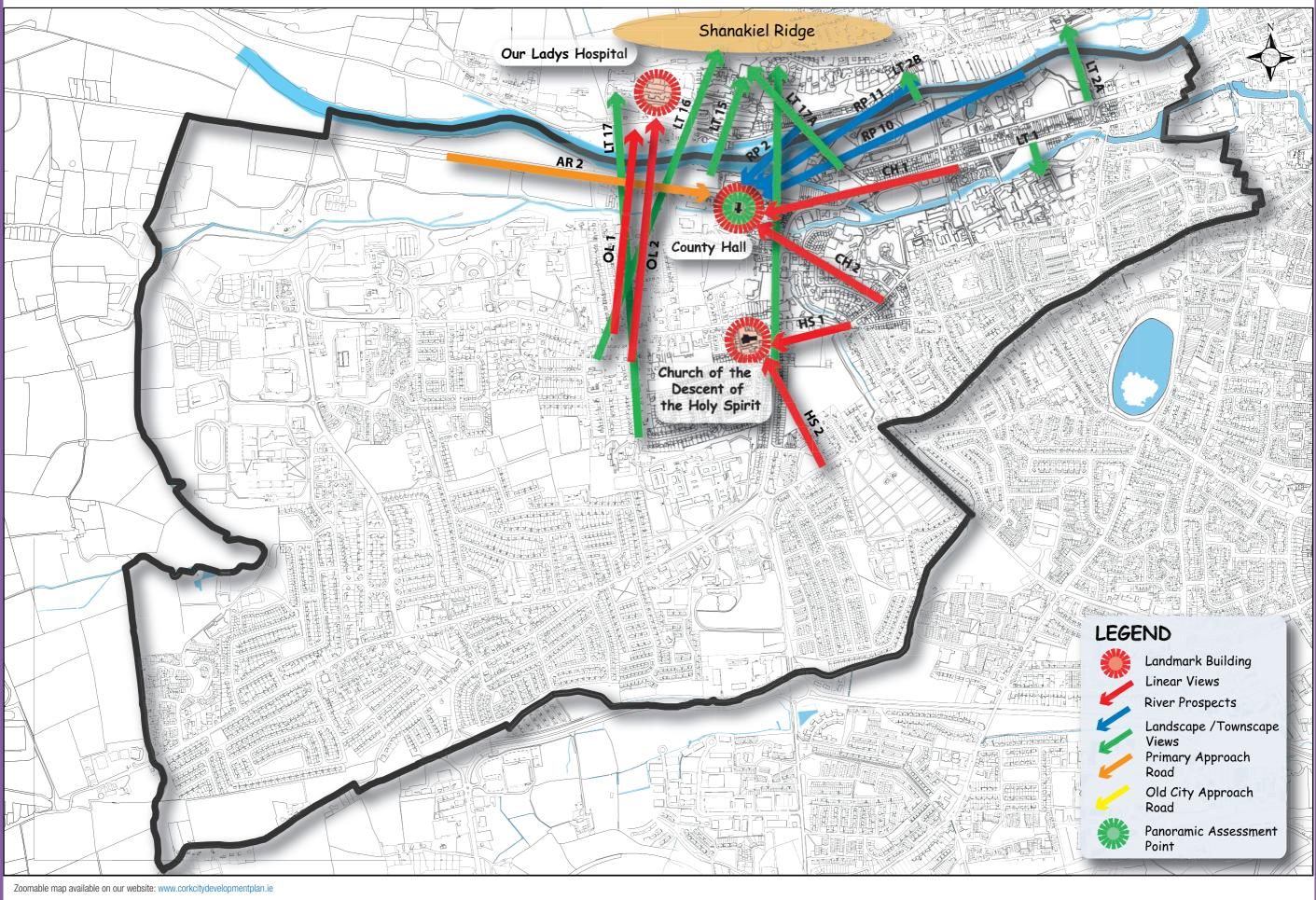


# MAP 17 - Views and Prospects: South-Centre

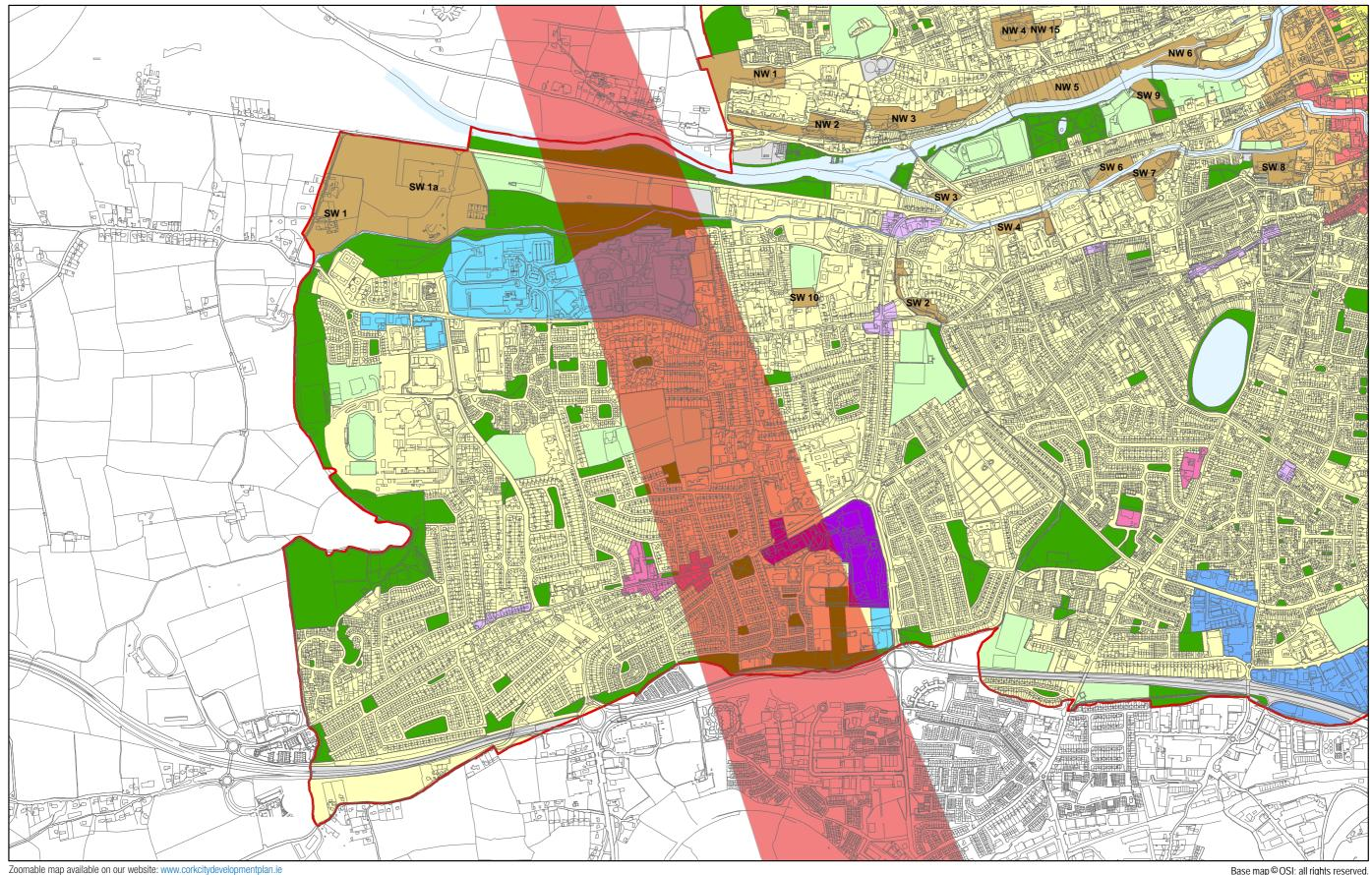


Zoomable map available on our website: www.corkcitydevelopmentplan.ie

# MAP 18 - Views and Prospects: South-West



# MAP 19 - Cork Public Safety Zone (Outer)



Airport Public Safety Zone

City Boundary

Cork City Development Plan 2015-2021

Base map ©OSI; all rights reserved.





Copyright Cork City Council 2015 – all rights reserved. Includes Ordnance Survey Ireland data reproduced under OSi. Licence number 2015/05/CCMA/CorkCityCouncil © Ordnance Survey Ireland. All rights reserved.